GLENN COUNTY Planning & Community Development Services Agency

225 North Tehama Street Willows, CA 95988 530.934.6540 www.countyofglenn.net



Donald Rust, Director

REQUEST FOR REVIEW

| COUNTY DEPARTMENTS/DISTRI | <u>CTS</u> | STATE AGENCIES | | | |
|--|--|---|--|--|--|
| □ Glenn County Agricultural Commodition County Air Pollution Commodition County Assessor □ Glenn County Building Inspector □ Glenn County Engineering & Summodition County Environmental Howard Glenn County Sheriff's Departmodition Glenn County Board of Supervious Glenn County Counsel Glenn County Planning Commist Glenn County Planning Commist Glenn LAFCO U.S. Army Corps of Engineers U.S. Fish and Wildlife Service U.S. Department of Agriculture U.S. Bureau of Reclamation - Wildlife Service County County Planning County Planning Commist Glenn LAFCO U.S. Army Corps of Engineers County Planning Count | trol District/CUPA or urveying Division ealth Department nent sors ssion | □ Central Valley Flood Protection Board □ Central Valley Regional Water Quality Control Board (RWQCB) □ State Water Resources Control Board – Division of Drinking Water □ Department of Alcoholic Beverage Control (ABC) □ Department of Public Utilities Commission □ Department of Conservation, Office of Mine Reclamation (OMR) □ Department of Conservation, Division of Oil, Gas, and Geothermal Resources □ Department of Fish and Wildlife □ Department of Food and Agriculture □ Department of Forestry and Fire Protection (Cal Fire) □ Department of Housing and Community Development (HCD) □ Department of Public Health □ Department of Toxic Substances Control (DTSC) □ Department of Transportation (Caltrans) □ Department of Water Resources (DWR) □ Office of the State Fire Marshall □ CalRecycle | | | |
| <u>OTHER</u> | | | | | |
| □ Orland Unit Water □ California Water Service Co. (Chico) □ Sacramento River National Wildlife Refuge □ City of Willows □ Comcast Cable (Chico Office) □ Community Services District: □ Pacific Gas and Electric Company (PG&E) □ Fire Protection District: Glenn-Codora □ Glenn County Resource Conservation District □ School District: Willows | | Northeast Center of the California Historical Resources Information System Grindstone Rancheria of Wintun-Wailaki Paskenta Band of Nomlaki Indians Mechoopda Indian Tribe of Chico Rancheria Colusa Indian Community Council Cachi Dehe Band of Wintun Indians | | | |
| DATE: | May 17, 2021 | | | | |
| | | e Permit Amendment 2000-010 01), Cell Tower Renewal | | | |
| PLANNER: | Greg Conant. | Assistant Planner; gconant@countyofglenn.net | | | |

APPLICANT/ **Subcarrier Communications**

OPERATOR: 139 White Oak Lane

Old Bridge, NJ 08857

LANDOWNER: **DEREK GIESBRECHT**

> 1918 State Route 45 Glenn, CA, 95943

PROPOSAL: PROJECT: Conditional Use Permit Amendment 2000-010

(AMMD2021-001), Cell Tower Renewal

On February 21, 2001, the Glenn County Planning Commission granted SBA Properties, Inc. Conditional Use Permit 2000-10 to construct a 185-foot lattice cellular tower with the potential for up to five carriers for collocation. Conditional Use Permit 2000-10 was approved for five years and expired on February 21, 2006. On October 15, 2004, Subcarrier Communications, Inc. assumed the use permit; and on May 6, 2009 applied for an amendment to renewed the Conditional Use Permit. On June 17, 2009 Glenn County Planning Commission approved a fifteen-year renewal from the February 21, 2006 expiration date.

On February 21, 2021 Conditional Use Permit 2000-010 expired; on May 11, 2021, Subcarrier Communications applied for a Conditional Use Permit amendment to renew Conditional Use Permit 2000-010 and continue the existing operation. This project is only for the extension of the conditional use permit; there are no expansion

proposed at this time.

Additional project information/documentation has been included.

Please refer to the attached application and plot plan.

LOCATION: The project site is 1918 State Route 45 in the community of Glenn;

located on the east side of State Route 45, south and west of the Sacramento River and north of State Route 162 within the

unincorporated area of Glenn County, California.

ZONING: "AE-40" Exclusive Agriculture Zone (36-acre minimum parcel size)

GENERAL PLAN: "Intensive Agriculture"

APN: 019-070-027 (108.00± acres)

FLOOD ZONES: Flood Zone "A" according to Flood Insurance Rate Map (FIRM) No.

> 06021C0650D, dated August 5, 2010 issued by the Federal Emergency Management Agency (FEMA). Flood Zone "A" is one of the Special Flood Hazard Areas (SFHAs) inundation by the 1% annual chance flood event. No base flood elevations or base flood

depths are shown within this zone.

The Glenn County Planning Division is requesting comments on this proposal for determination of completeness, potential constraints, and/or proposed conditions of approval. If comments are not received by <u>Friday, June 4, 2021</u>, it is assumed that there are no specific comments to be included in the initial analysis of the project. Comments submitted by e-mail are welcomed. Thank you for considering this matter.

AGENCY COMMENTS:

Please consider the following:

- 1. Is the information in the application complete enough to analyze impacts and conclude review?
- 2. Comments may include project-specific code requirements unique to the project. Cite code section and document (i.e. General Plan, Subdivision Map Act, etc.).
- 3. What are the recommended Conditions of Approval for this project and justification for each Condition? When should each Condition be accomplished (i.e. prior to any construction at the site, prior to recording the parcel map, filing the Final Map, or issuance of a Certificate of Occupancy, etc.)?
- 4. Are there significant environmental impacts? What mitigation(s) would bring the impacts to a less than significant level? When should mitigation(s) be accomplished (i.e. prior to recording parcel map, filing Final Map, or Certificate of Occupancy, etc.)?

GLENN COUNTY PLANNING AND COMMUNITY **DEVELOPMENT SERVICES AGENCY**

255 Tehama Street Willows, CA 95988 (530) 934-6540

planning@countyofglenn.net

APPLICATION FOR CONDITIONAL USE PERMIT

NOTE: FAILURE TO ANSWER APPLICABLE QUESTIONS AND REQUIRED ATTACHMENTS COULD DELAY THE

| | PROCESSING | OF YOUR APPLICATION. | | | |
|----|--|----------------------|--|--|--|
| 1. | Applicant(s): | | | | |
| | Name: | | | | |
| | Address: | | | | |
| | Phone: | _ E-Mail | | | |
| 2. | Property Owner(s): | | | | |
| | Name: | | | | |
| | Address: | | | | |
| | Phone: | _ E-Mail | | | |
| 3. | Engineer/Person who Prepared Site Plan (if applicable): | | | | |
| | Name: | | | | |
| | Address: | | | | |
| | Phone: | _ E-Mail | | | |
| 4. | Name and address of property owner's duly authorized agent (if applicable who is to be furnished with notice of hearing (§65091 California Government Code). | | | | |
| | Name: | | | | |
| | Mailing Address: | | | | |

Revised 2020 Page 1 of 3

| Existing | Use of Property: | | | | | |
|-----------|---|------------|------------------|-----------------|---------|--|
| Request | equest or Proposal: | | | | | |
| | | | | | | |
| | | | | | | |
| Address | and Location of Proje | ect: | | | | |
| Current | Assessor's Parcel Nu | ımber(s):_ | | | | |
| Existing | Zoning (http://gis.gcp | pwa.net/: | zoning/): | | | |
| proposa | any additional inform I. Example - number o loadings per day: | | , | | 0 , | |
| | | | | | | |
| | | | | | | |
| Sotback | Dimensions (Distance | o from pr | oporty line to p | roposod stru | eturo): | |
| | ft. | e nom pr | South: | • | ciure). | |
| | | | | | | |
| | ft. | | West: | ft. | | |
| Other Se | etback/s: | ft. | | | | |
| Provide | the following informat | tion: | | | | |
| Size of A | Assessor Parcel: | | _sq.ft. | | _acres | |
| Mean he | eight of structure: | ft. | Peak height | of structure: _ | ft. | |
| Dimensi | | | | | | |
| | ons of proposed inclu | ıding ove | rhangs: | ft. x | ft. | |
| | ons of proposed incluus | | | ft. x | ft. | |

Revised 2020 Page 2 of 3

Applicant(s):

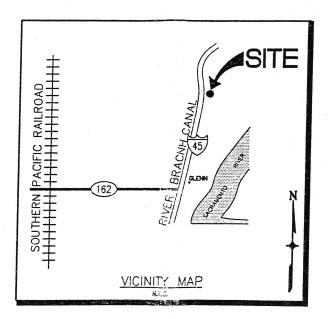
DECLARATION UNDER PENALTY OF PERJURY

(Must be signed by Applicant(s) and Property Owner(s))
(Additional sheets may be necessary)

The Applicant(s) and/or Property Owner(s), by signing this application, shall be deemed to have agreed to defend, indemnify, release and hold harmless the County, its agents, officers, attorneys, employees, boards and commissions from any claim, action or proceeding brought against the foregoing individuals or entities, the purpose of which is to attack, set aside, void or null the approval of this development entitlement or approval or certification of the environmental document which accompanies it, or to obtain damages relating to such action(s). This indemnification agreement shall include, but not be limited to, damages, costs expenses, attorney fees or expert witness fees that may be asserted by any person or entity, including the applicant, arising out of or in connection with the approval of the entitlement whether or not there is concurrent passive or active negligence on the part of the County.

Revised 2020 Page 3 of 3

| 1" | | | |
|--|------------------|--|--|
| ABBREVIATIONS & SYMBOLS | | | |
| AC ASPHALTIC CONCRETE GND GROUND ADJ. ADJUSTABLE GPS GEOSTATIONARY AFF ABOVE FINISHED FLOOR AFG ABOVE FINISHED GRADE INT. INTERIOR ALUM. ALUMINUM MAX. MAXIMUM AMSL ABOVE MEAN SEA LEVEL MECH. MECHANICAL APPROX. APPROXIMATE AWG AMERICAN WIRE GAUGE MIN. MINIMUM BCW BARE COPPER WIRE N.T.S. NOT TO SCALE BLKG. BLOCKING O.C. ON CENTER CAB. CABINET OPP. OPPOSITE CLG. CEILING PL PLATE CONC. CONCRETE S.F. SQUARE FOOT CONT. CONTINUOUS SHT SHEET CU COPPER STL. STEEL DIA. DIAMETER SUSP. SUSPENDED DWG. DRAWING TINND TINNED E EXISTING TO REMAIN T.O.C. TOP OF CONCRETE EA. EACH TYP. TYPICAL EL ELEVATION ELEC. ELECTRICAL EQ. EQUIPMENT W.W.F. WELDED WIRE FABRIC EXIST. EXISTING W/ WITH EXT. EXTERIOR GALY. GALVANIZED DETAIL NUMB AXX MAXIMUM MAX. MAXIMUM MA | ROSS G BER | | |



GLEN CAOSG24-S

GENERAL NOTES

1. ADA COMPLIANCE: PCS FACILITY IS NOT STAFFED AND NOT NORMALLY OCCUPPIED.

LEGAL DESCRIPTION

SITE PARCEL NO: 019-07-0-027-0

SITE NAME: GLENN

LEGAL DESCRIPTION:

THAT REAL PROPERTY IN THE COUNTY OF GLENN, STATE OF CALIFORNIA. STIVATE IN THE SOUTH HALF OF SECTION 55, SUBDIVISION OF THE CLENN RANCH, BEING ALSO A PORTION OF THE REMAINING LANDS AS SHOWN ON PARCEL MAP NO. 83-27, FILED FEBRUARY 10, 1984 IN BOOK 9 OF PARCEL MAPS, AT PAGE 21, GLENN COUNTY RECORDS, AND BEING MORE PARTICULARLY DESCRIBED AS FOLLOWS:

BEGINNING AT A POINT THAT IS DISTANT NORTH 61"45"33" EAST 71.12 FEET FROM THE SOUTHWEST CORNER OF SAID SECTION 55; THENCE, FROM SAID POINT OF BEGINNING, NORTH 00'00'24" WEST 100.00 FEET; THENCE NORTH 89"59"06" EAST 100.00 FEET; THENCE SOUTH 00"00"24" EAST 100.00 FEET; THENCE SOUTH 89'59'06" WEST 100.00 FEET TO THE POINT OF BEGINNING.

CONTAINING 0.23 ACRES OF LAND, MORE OR LESS.

The basis of bearings for this description is the california coordinate system, N.A.D. 27, $\underline{\text{ZONE 2}}$

PROJECT INFORMATION

SITE ADDRESS: STATE HIGHWAY 45 GLENN, CA 95943

ZONING CLASSIFICATION: AG

AREA OF CONSTRUCTION (SQ FT): 10,000 SF

OCCUPANCY CLASSIFICATION: U (UNMANNED

TELECOMMUNICATIONS FACILITY)

PROJECT DIRECTORY

ABE GIESBRECHT, JR. 2632 HIGHWAY 45

GLENN, CA 95943

APPLICANT: SBA PROPERTIES, INC.

2386 FAIR OAKS BLVD.

SACRAMENTO, CA 95825

CONTACT: DOUG DIETER (916) 481-6095

AGENT:

MERICOM CORPORATION

4700 NORTHGATE BLVD. SACRAMENTO, CA 95834

(916) 920-2343 FAX

CONTACT: TOM DELUCA (916) 920-7900

ENGINEER: MERICOM CORPORATION 4700 NORTHGATE BLVD.

SACRAMENTO, CA 95834

CONTACT: ALLEN MAHNCKE/MARK NANNEY

(916) 920-7900

DRAWINGS

TITLE SHEET

SURVEY

SITE PLAN AND ENLARGED SITE PLAN

ELEVATION A-3DETAILS

E-1 ELECTRICAL PLAN

E-2 E-3 E-4 GROUNDING PLAN

DETAILS


| | NO. | DATE | REVISION | BY | СНКД | APVLS |
|---|-------------|----------------|-----------------------|-----|------|-------|
| | \triangle | 02 08 01 | ISSUED FOR SBA REVIEW | MAN | м | |
| | \triangle | | • | | | |
| | \triangle | | | | | |
| | \triangle | | | | | |
| | \triangle | | | | | |
| | \triangle | | | | | |
| I | Δ | | • | | | |





CORPORATION Northwestern Regional Office
4700 Northgate Blvd., Suite 160
Sacramento, CA 95834
Tel: 916.920.7900
Fax: 916.920.2343

Corporate Headquarters
CA 92630
Tel: 949.740.7989



| SITE | INFORMATION |
|-------|------------------|
| | GLENN |
| | STATE HIGHWAY 45 |
| | GLENN, CA 95943 |
| | CNSS-66501-00 |
| DESIG | N TYPE · |

LATTICE TOWER AND FENCED AREA

SHEET TITLE

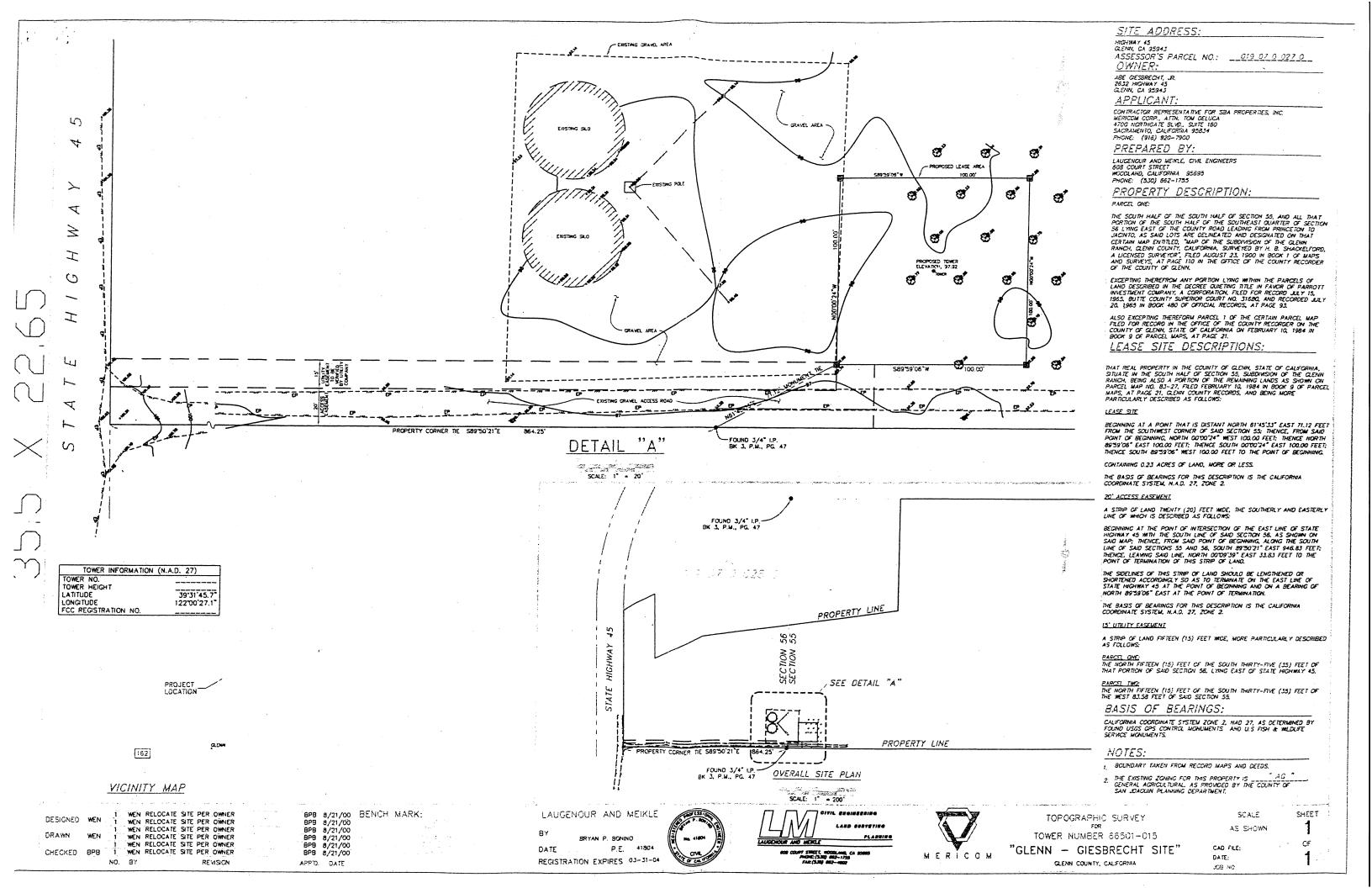
DWG NAME: T1

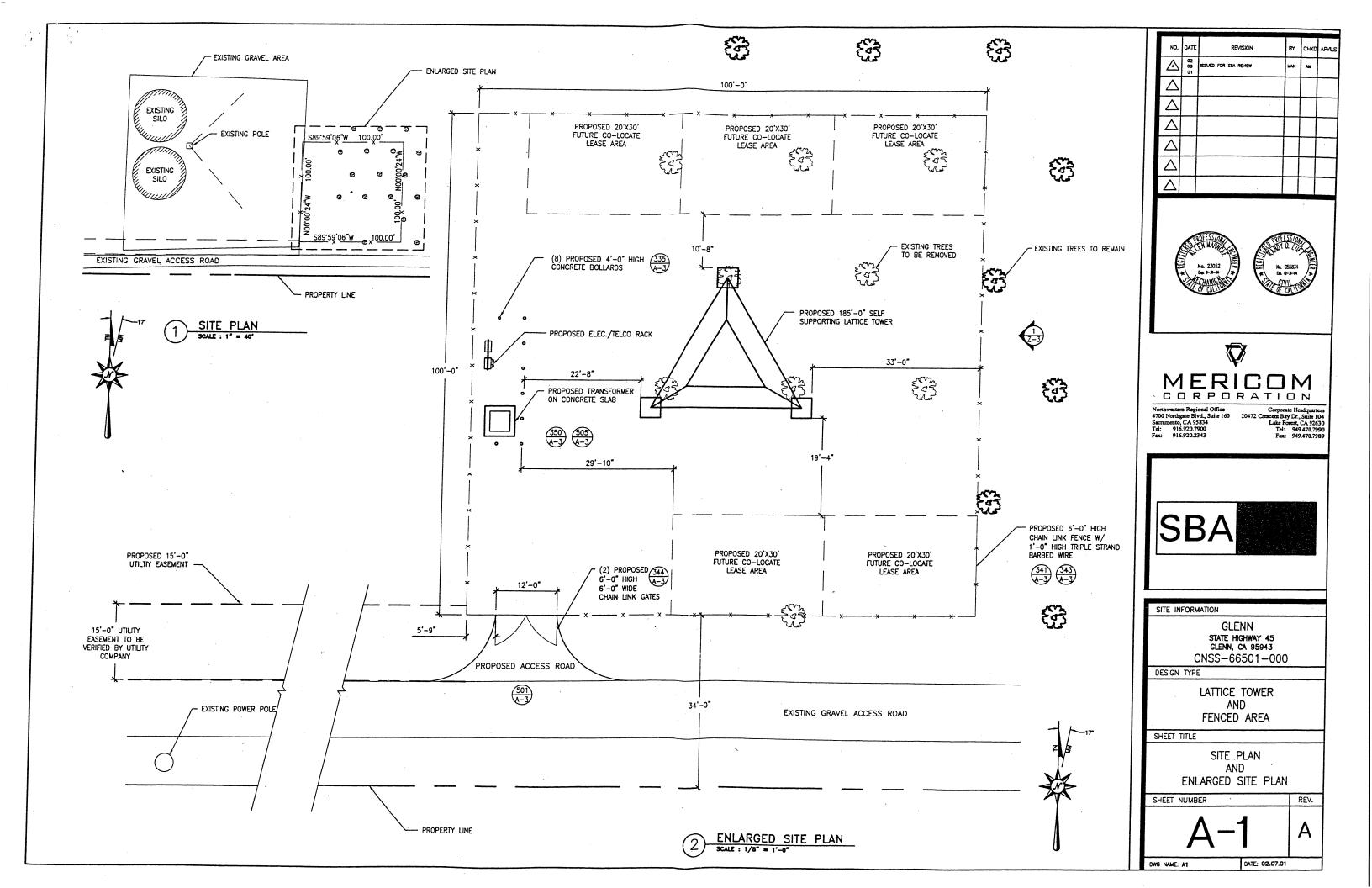
TITLE SHEET

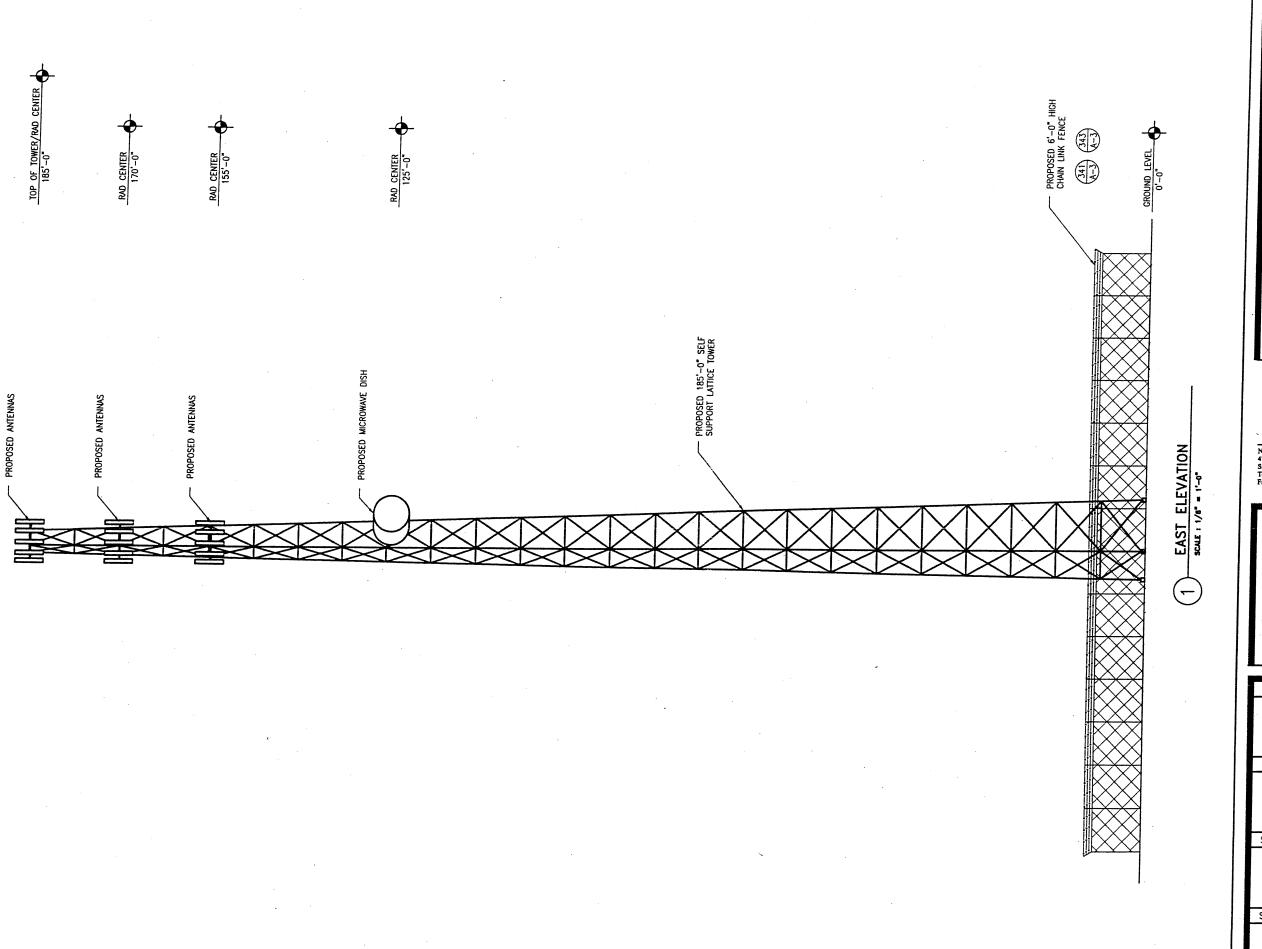
SHEET NUMBER

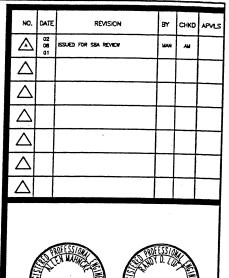
REV.

DATE: 02.07.01















Northwestern Regional Office 4700 Northgate Blvd., Suite 160 Sacramento, CA 95834 Tel: 916.920.7900 Fax: 916.920.2343 Corporate Headquarters
72 Crescent Bay Dr., Suite 104
Lake Forest, CA 92630
Tel: 949.470.7990
Fax: 949.470.798



SITE INFORMATION

GLENN STATE HIGHWAY 45 GLENN, CA 95943 CNSS-66501-000

DESIGN TYPE

LATTICE TOWER AND FENCED AREA

SHEET TITLE

ELEVATION

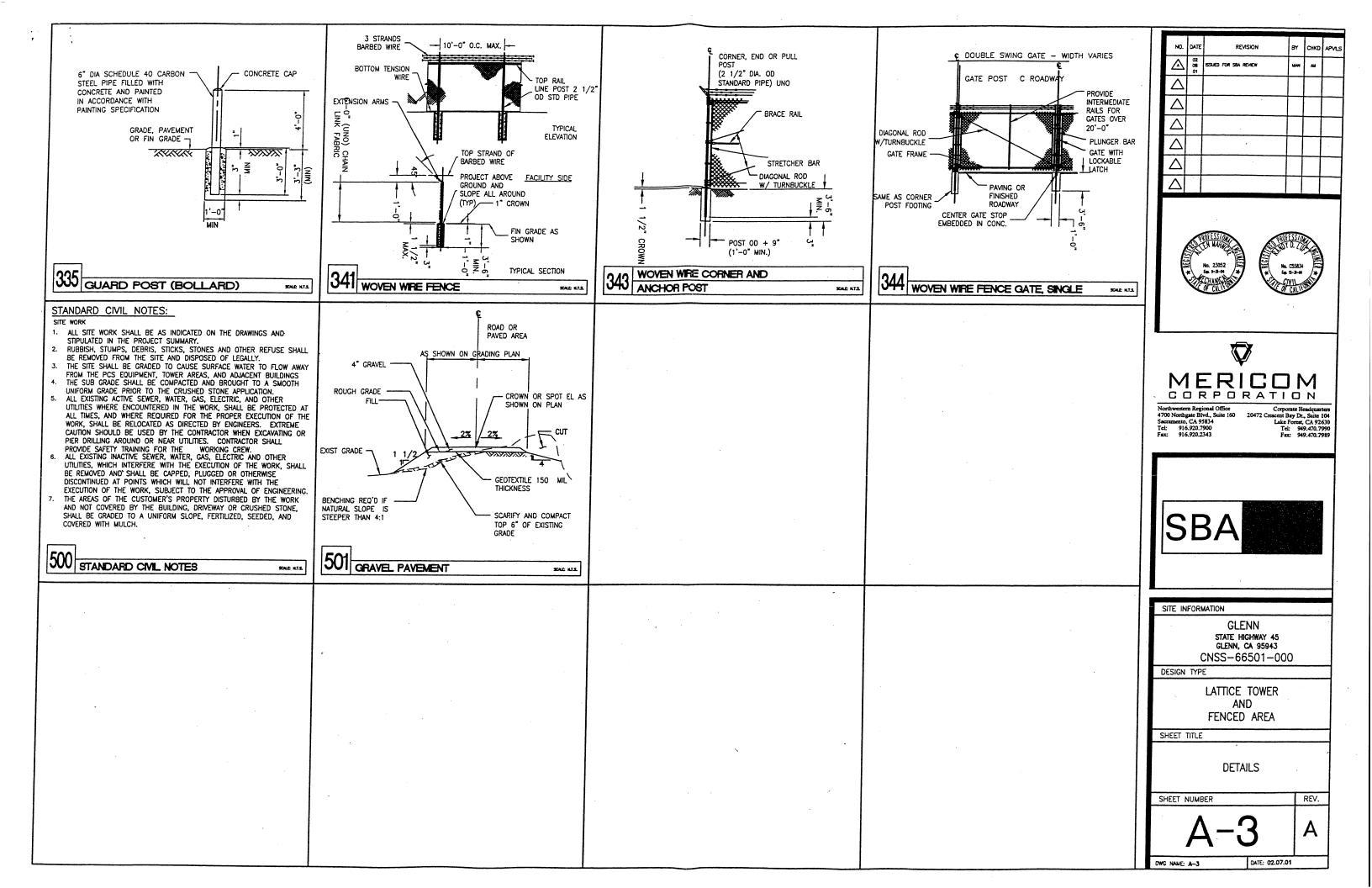
SHEET NUMBER

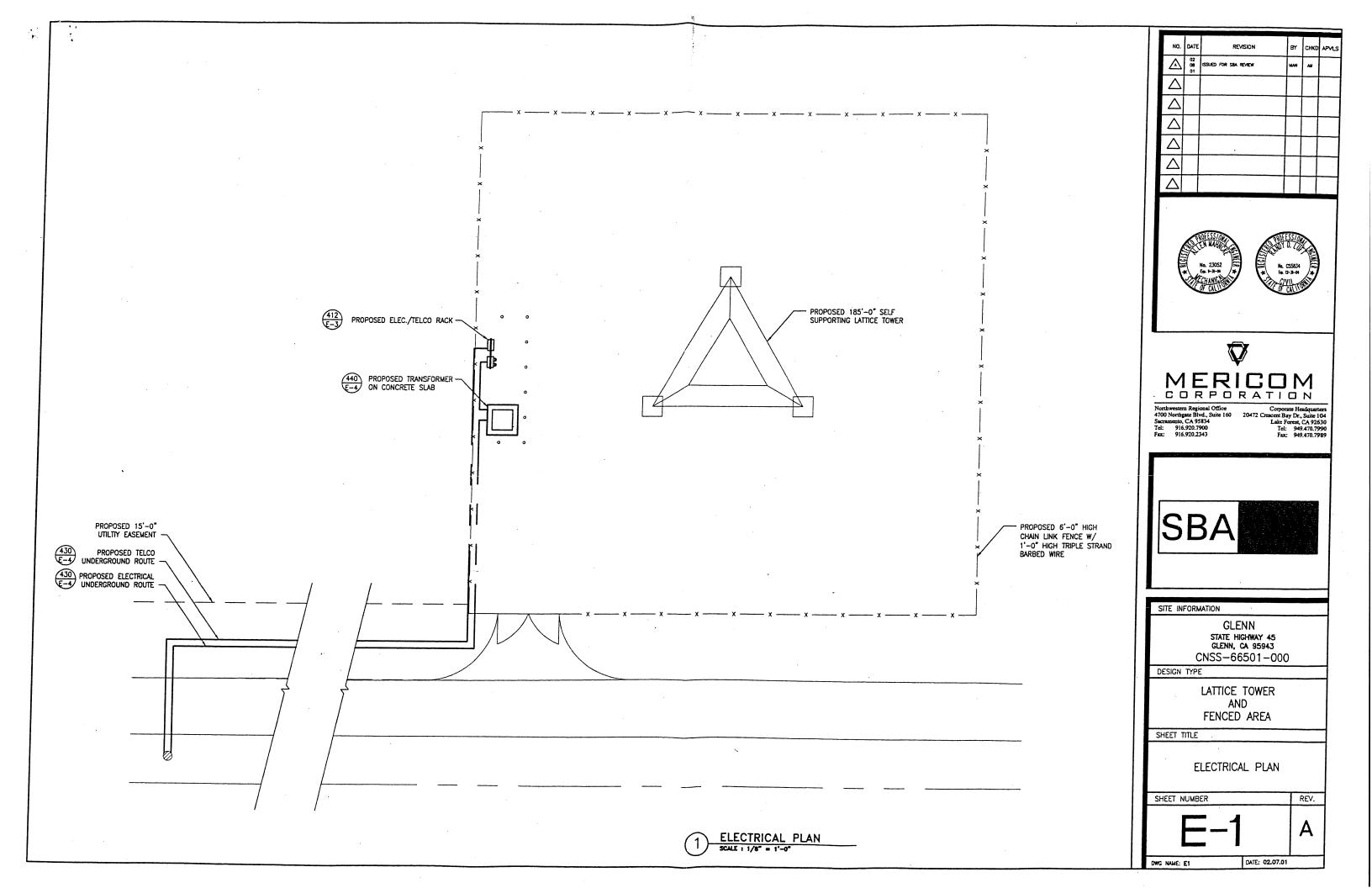
A-2

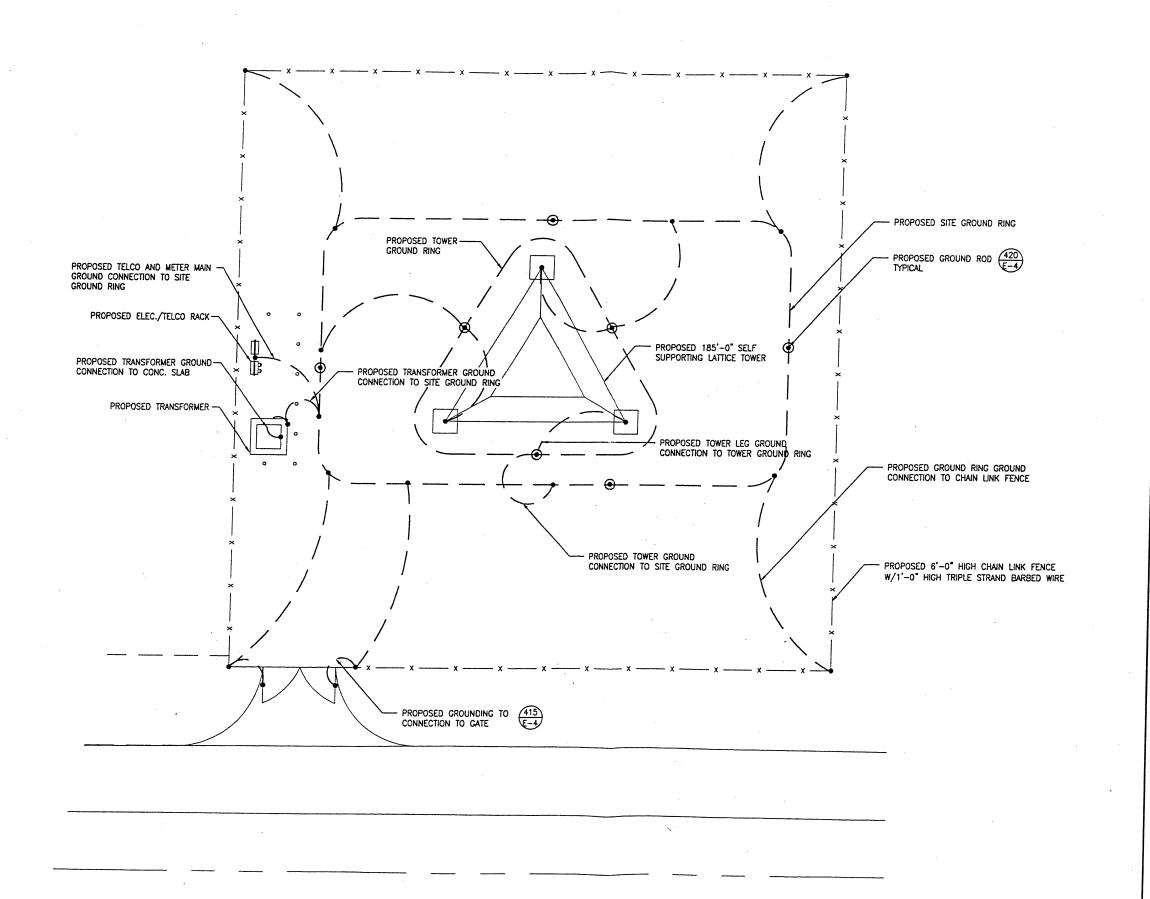
C NAME: A2

DATE: 02.07.01

Α







02 06 SSSUED FOR SBA REVIEW Δ Δ







Northwestern Regional Office
4700 Northgate Blvd., Suite 160
Sacramento, CA 95834
Tel: 916.920.7900
Fax: 916.920.2343

Corporate Headquarters
20472 Crescent Bay Dr., Suite 104
Lake Forest, CA 92630
Tel: 949.470.7989



SITE INFORMATION

GLENN STATE HIGHWAY 45 GLENN, CA 95943 CNSS-66501-000

DESIGN TYPE

LATTICE TOWER AND FENCED AREA

SHEET TITLE

GROUNDING PLAN

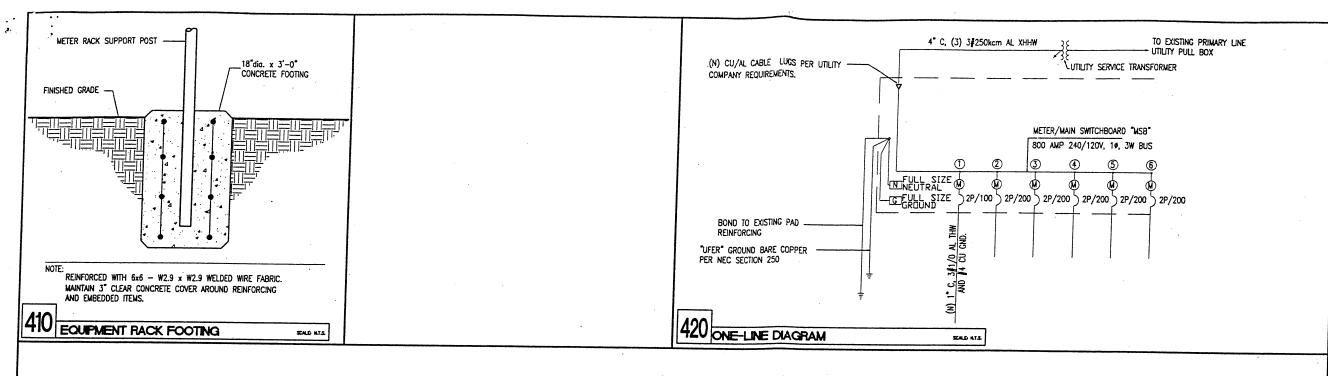
SHEET NUMBER

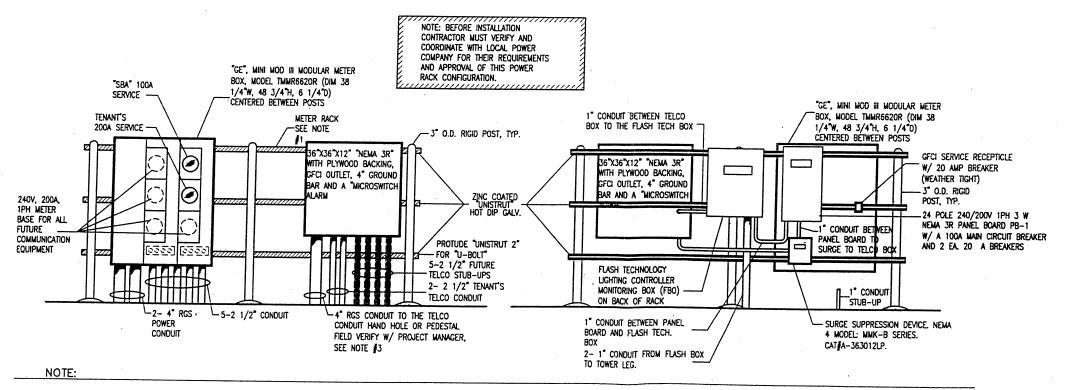
DATE: 02.07.01

REV.

DWG NAME: E2

GROUNDING PLAN SCALE : 1/8" = 1'-0"



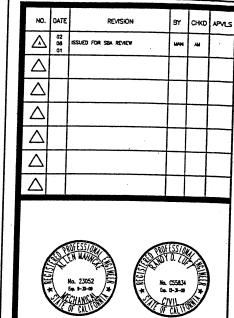


1. METER RACK SHALL BE 10'-0" FEET SIDE BY 6'-0" WIDE. 2. CONTRACTOR SHALL INSTALL A 1" CONDUIT FROM FLASH FRAME SHALL BE HOT DIP CALY. "UNI-STRUT", CONNECT TO TECH MONITORING BOX TO THE PANEL BOARD AND FROM POST W/ "U-BOLT". SPRAY GALVANIZED BARE AREAS. COORDINATED OTHER DIMENSIONS WITH EQUIPMENT USED. SEE FOUNDATION DETAIL FOR FOOTING INFORMATION TYPICAL OF ALL 3" O.D. SUPPORT POSTS.

THE TELCO BOX TO THE FLASH TECH BOX. INSTALL 1" CONDUIT FROM TELCO BOX TO THE PANEL BOX SHALL BE RIGID GALV. STEEL (RGS) ABOVE GRADE AND PVC SCHEDULE 40 BELOW GRADE. CONTRACTOR SHALL VERIFY TYPE AND NUMBER OF CONDUCTORS TO BE INSTALLED WITH SBA TOWERS INC.

3. CONTRACTOR SHALL INSTALL 4" TELCO CONDUIT FROM THE UTILITY TELCO RACK TO THE TELCO HAND HOLE. CONDUITS SHALL BE RIGID GALV, STEEL (RGS) ABOVE GRADE AND PVC SCHEDULE 40 BELOW GRADE. CONTRACTOR SHALL VERIFY TYPE AND NUMBER TELCO CABLES TO BE INSTALLED WITH SBA TOWERS, INC.

4. CONTRACTOR SHALL INSTALL 2-#12, #12G-3/4°C FROM PANEL BOARD PB-1 LOCATED ON THE METER RACK TO THE LIGHTING CONTROLLER, CONDUITS SHALL BE RIGID CALV. STEEL (RGS) ABOVE GRADE AND PVC SCHEDULE 40 BELOW GRADE





Northwestern Regional Office 4700 Northgate Blvd., Suite 160 Sacramento, CA 95834 Tel: 916.920.7900 Fax: 916.920.2343

Corporate Headquarters 20472 Crescent Bay Dr., Suite 104 Lake Forest, CA 92630 Tel: 949.470.7990 Fax: 949.470.7989



SITE INFORMATION GLENN STATE HIGHWAY 45 GLENN, CA 95943 CNSS-66501-000 DESIGN TYPE

LATTICE TOWER AND FENCED AREA

SHEET TITLE

DWG NAME: E3

DETAILS

SHEET NUMBER

DATE: 02.06.01

REV.

412 EQUIPMENT RACK DETAIL

SCALE ATS

